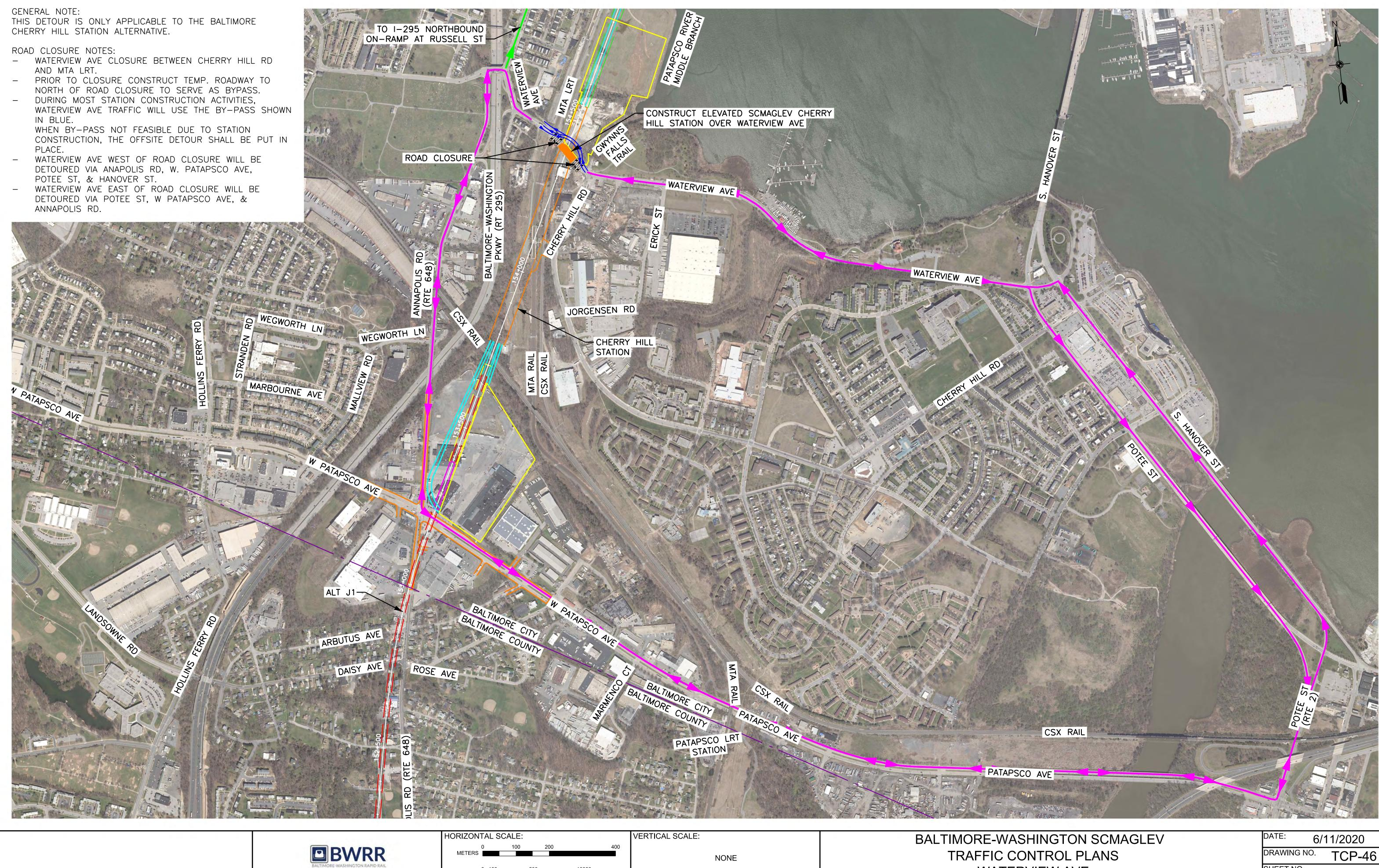


BWRR BALTIMORE-WASHINGTON RAPID RAIL

NONE

TRAFFIC CONTROL PLANS ANNAPOLIS RD DETOUR

DRAWING NO. TCP-45 SHEET NO.



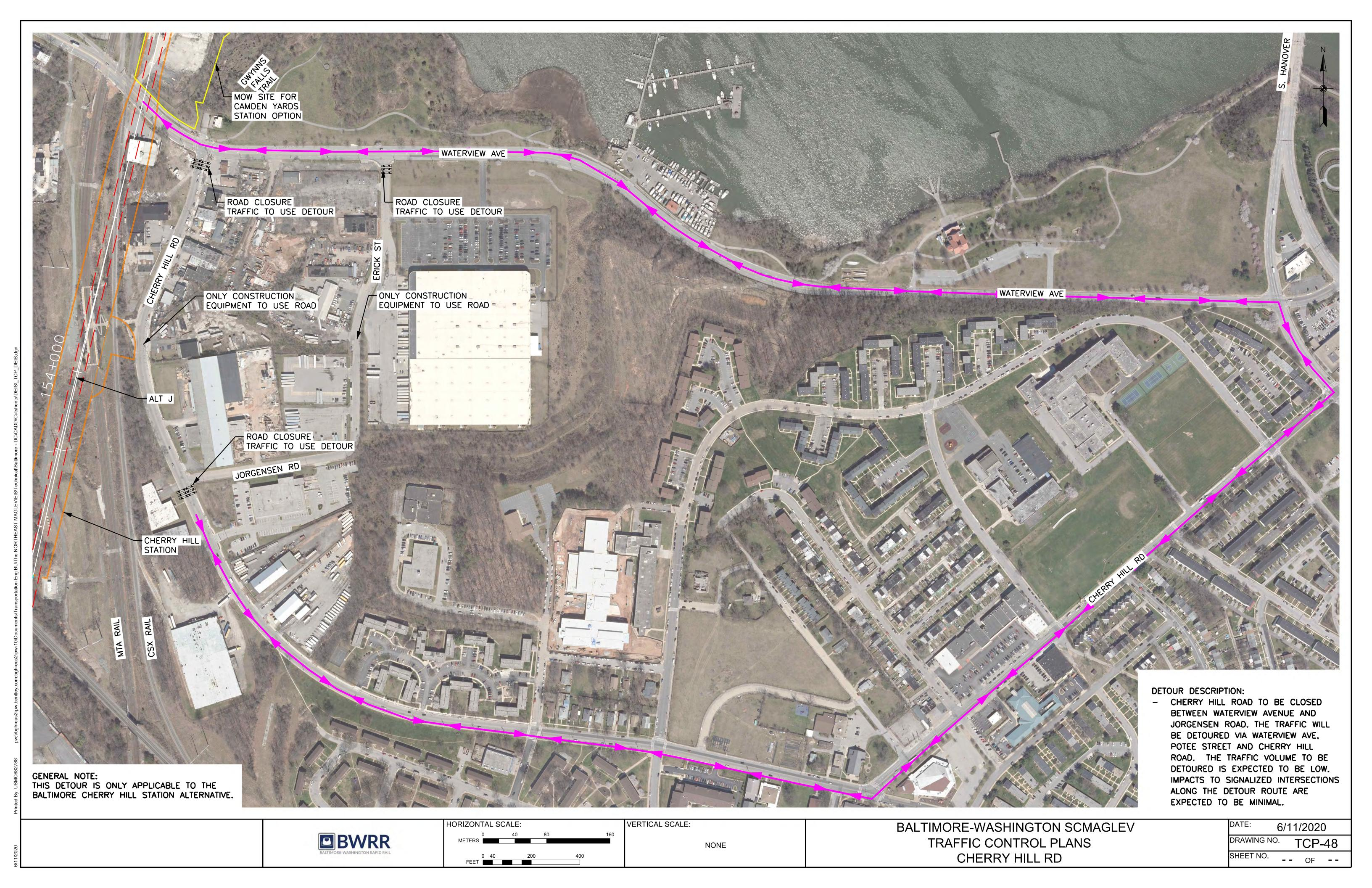
SHEET NO.

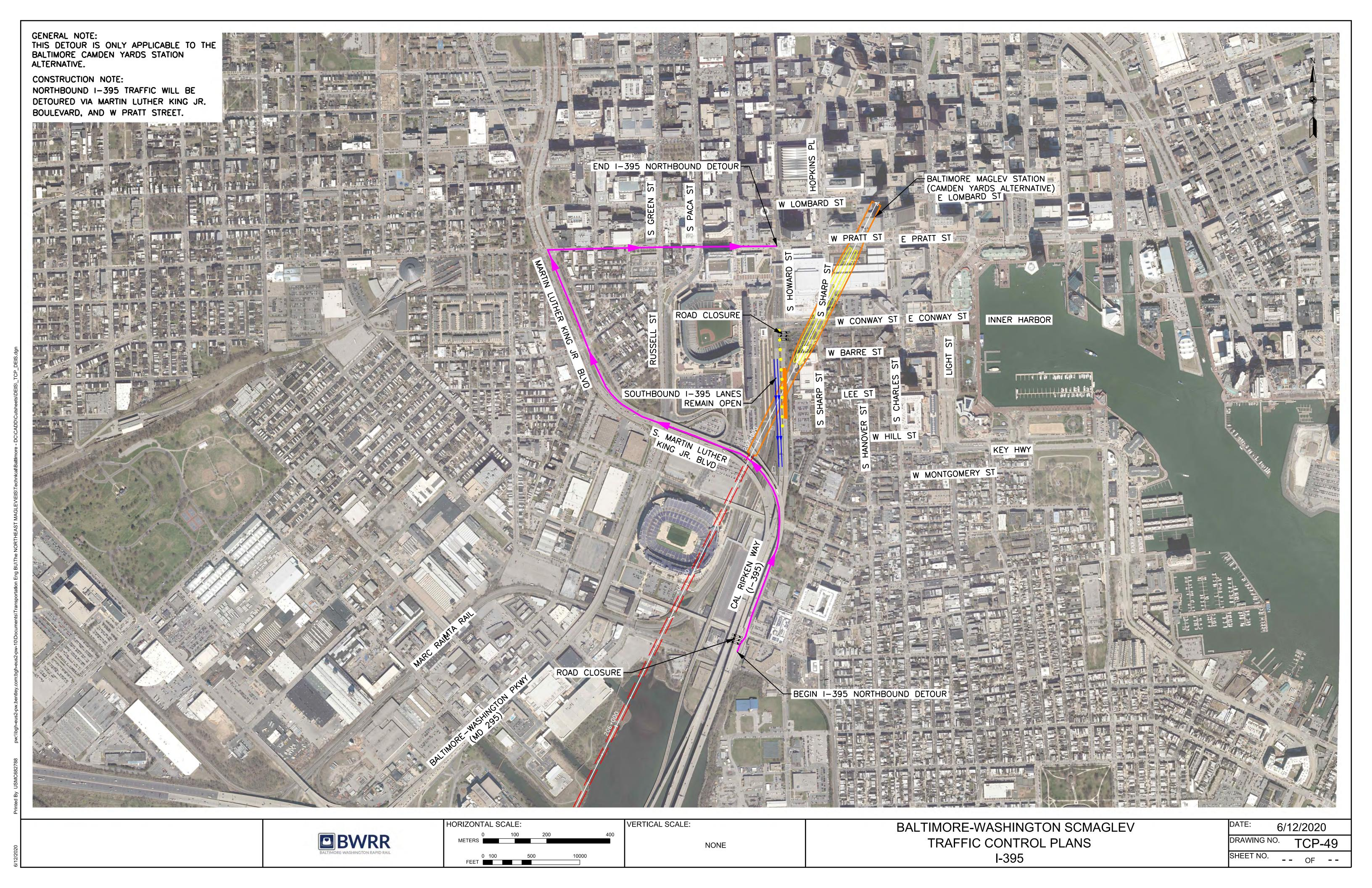
WATERVIEW AVE

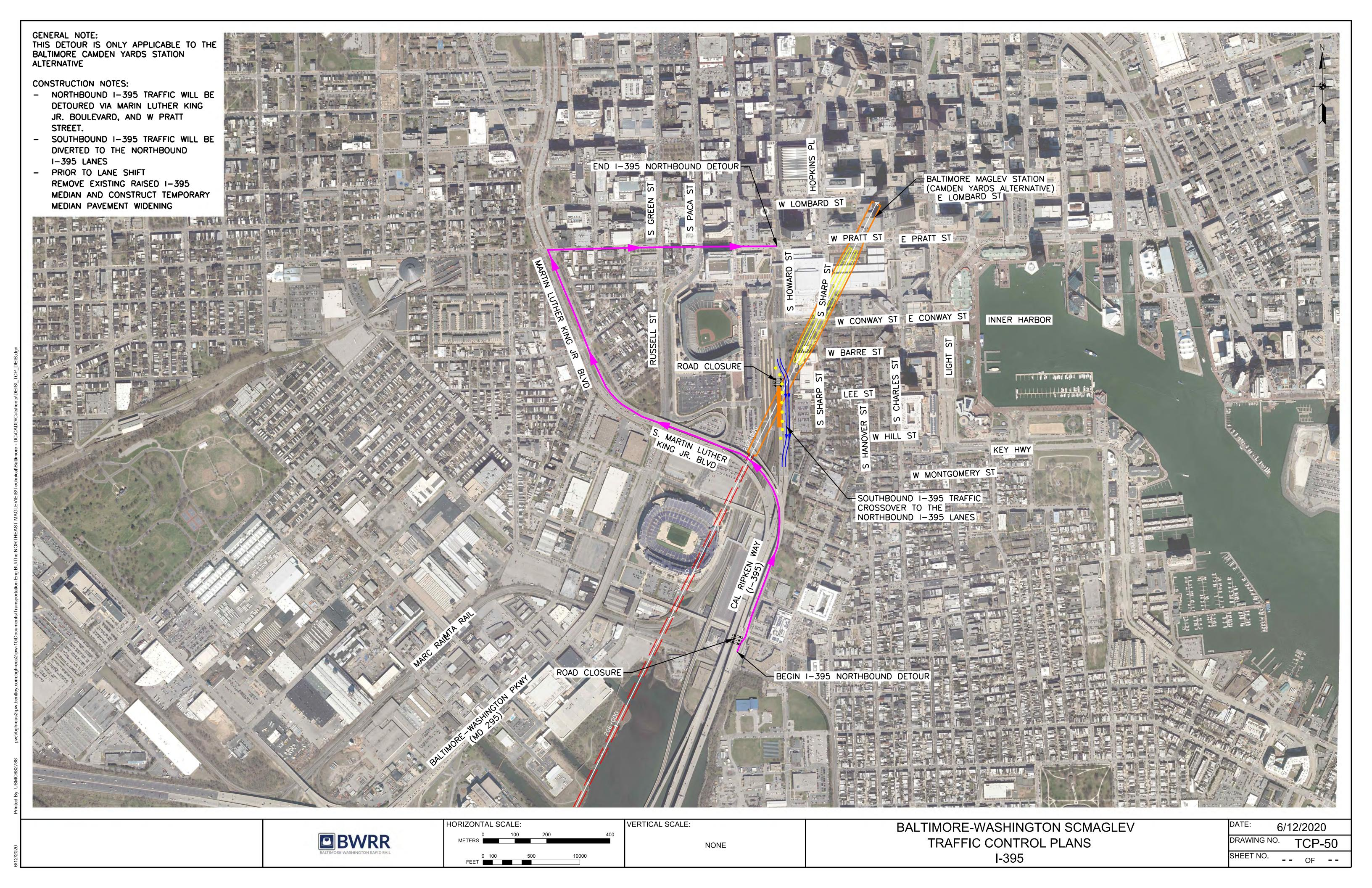


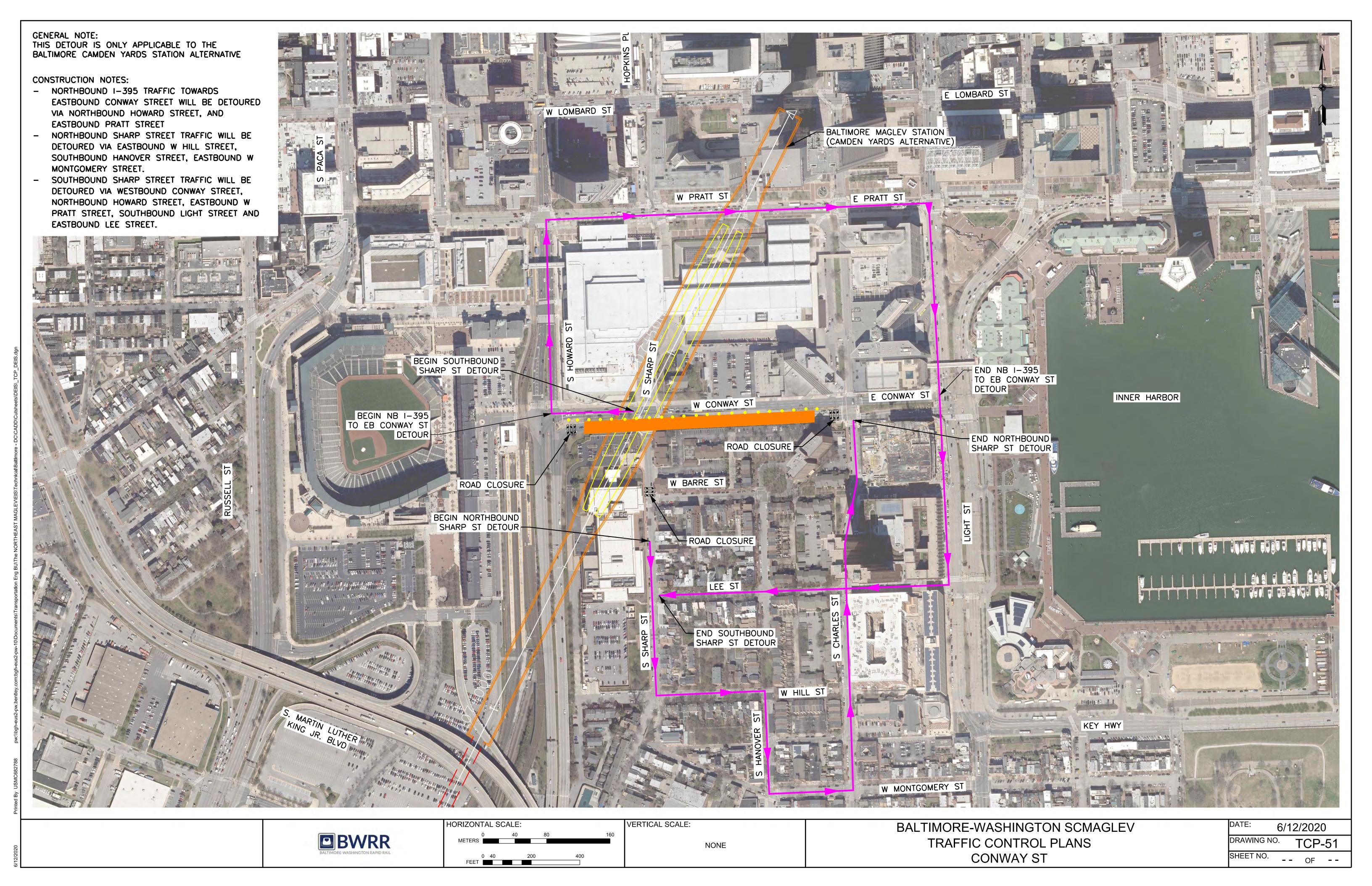
CHERRY HILL RD & WATERVIEW AVE

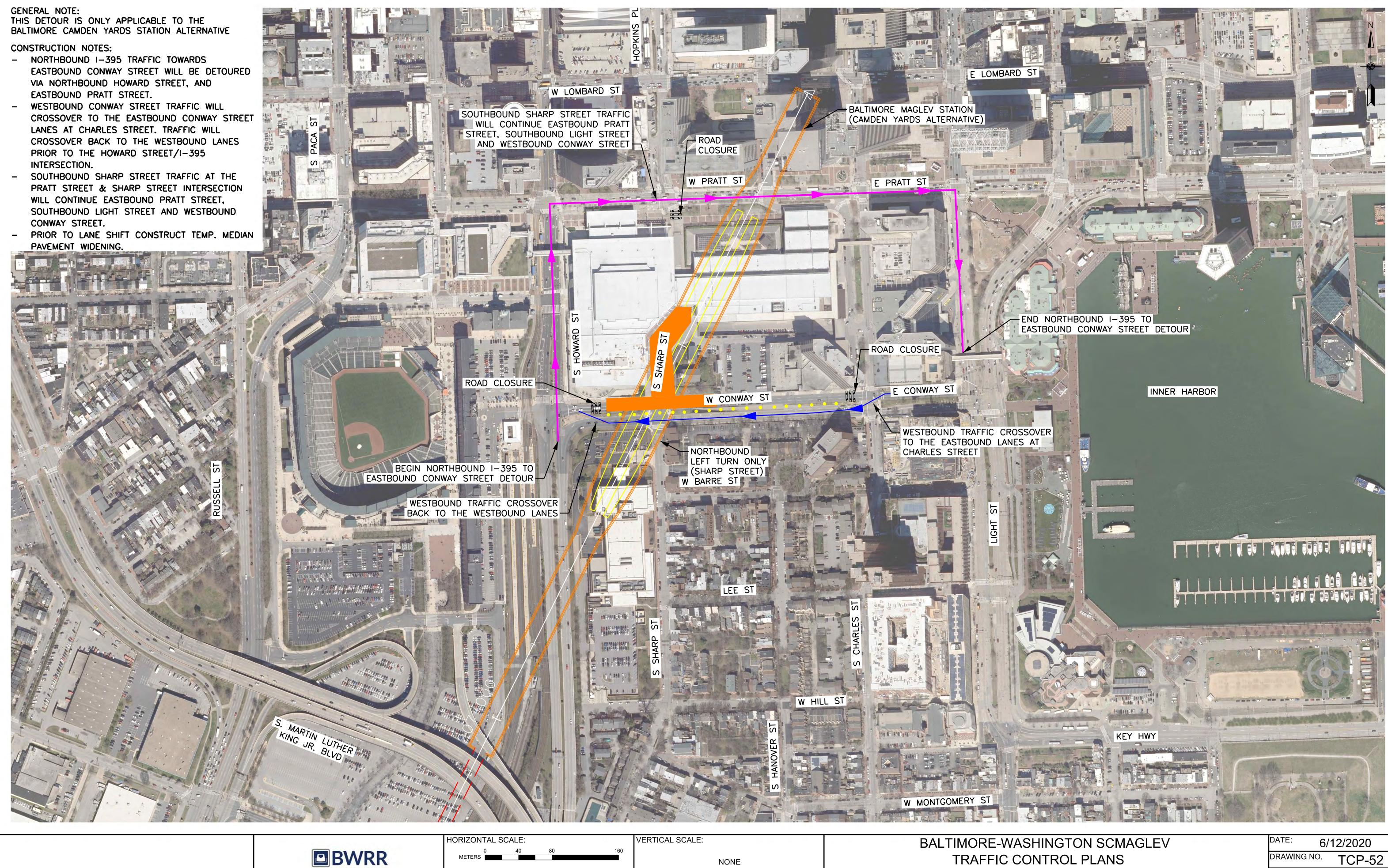
SHEET NO. -- OF --





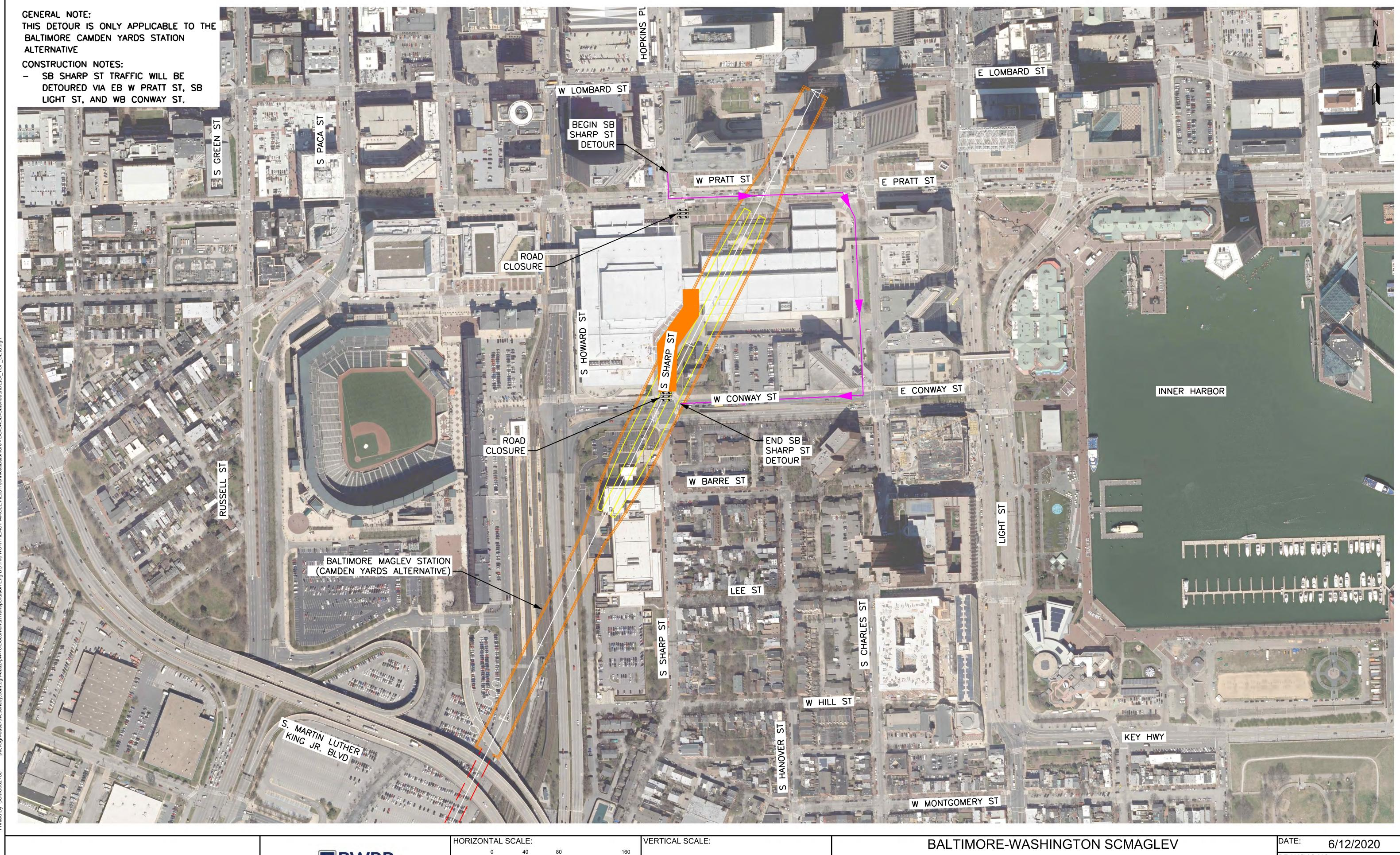






SHEET NO.

**CONWAY ST** 

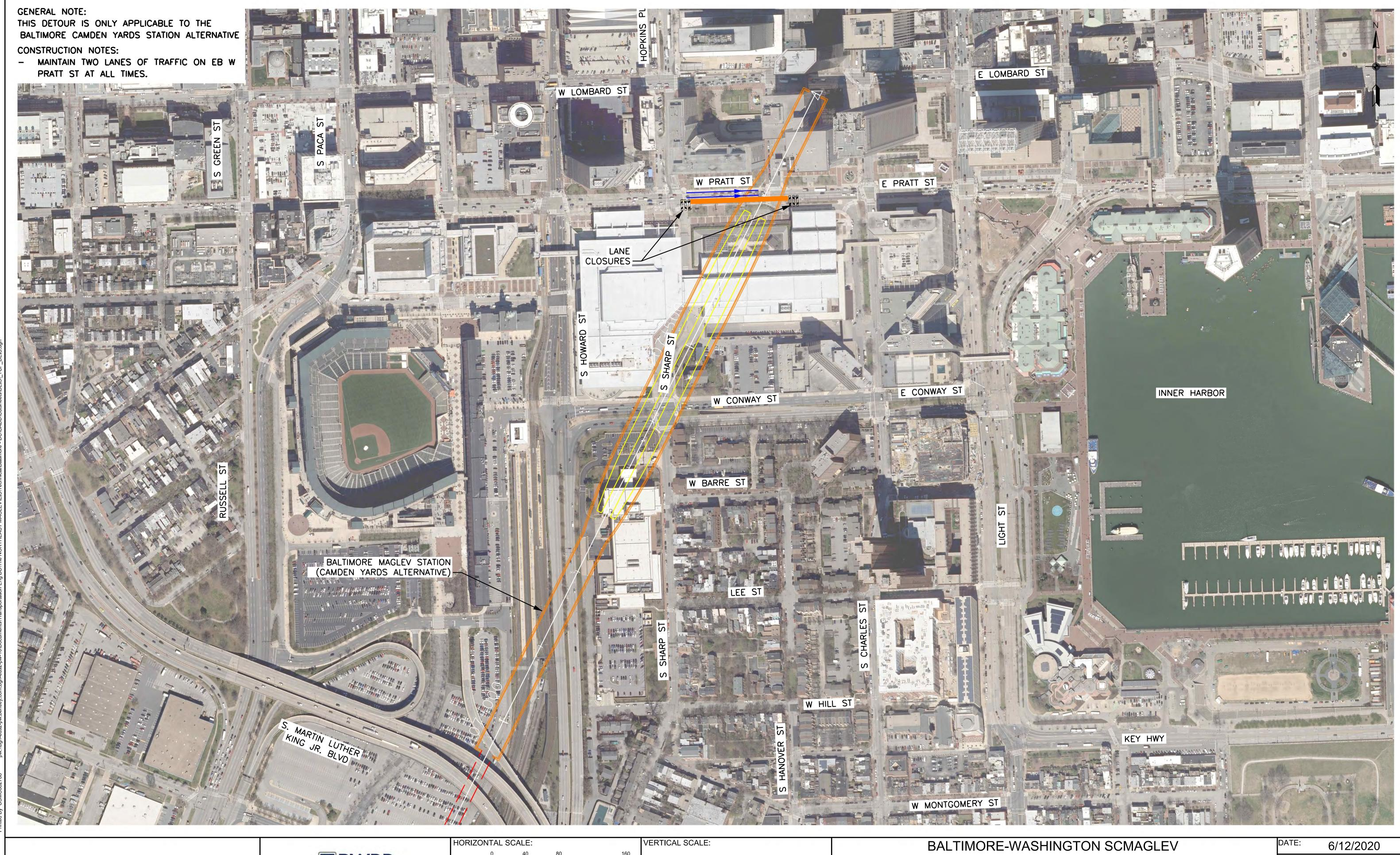


BWRR BALTIMORE-WASHINGTON RAPID RAIL

NONE

TRAFFIC CONTROL PLANS SHARP ST

DRAWING NO. TCP-53 SHEET NO.

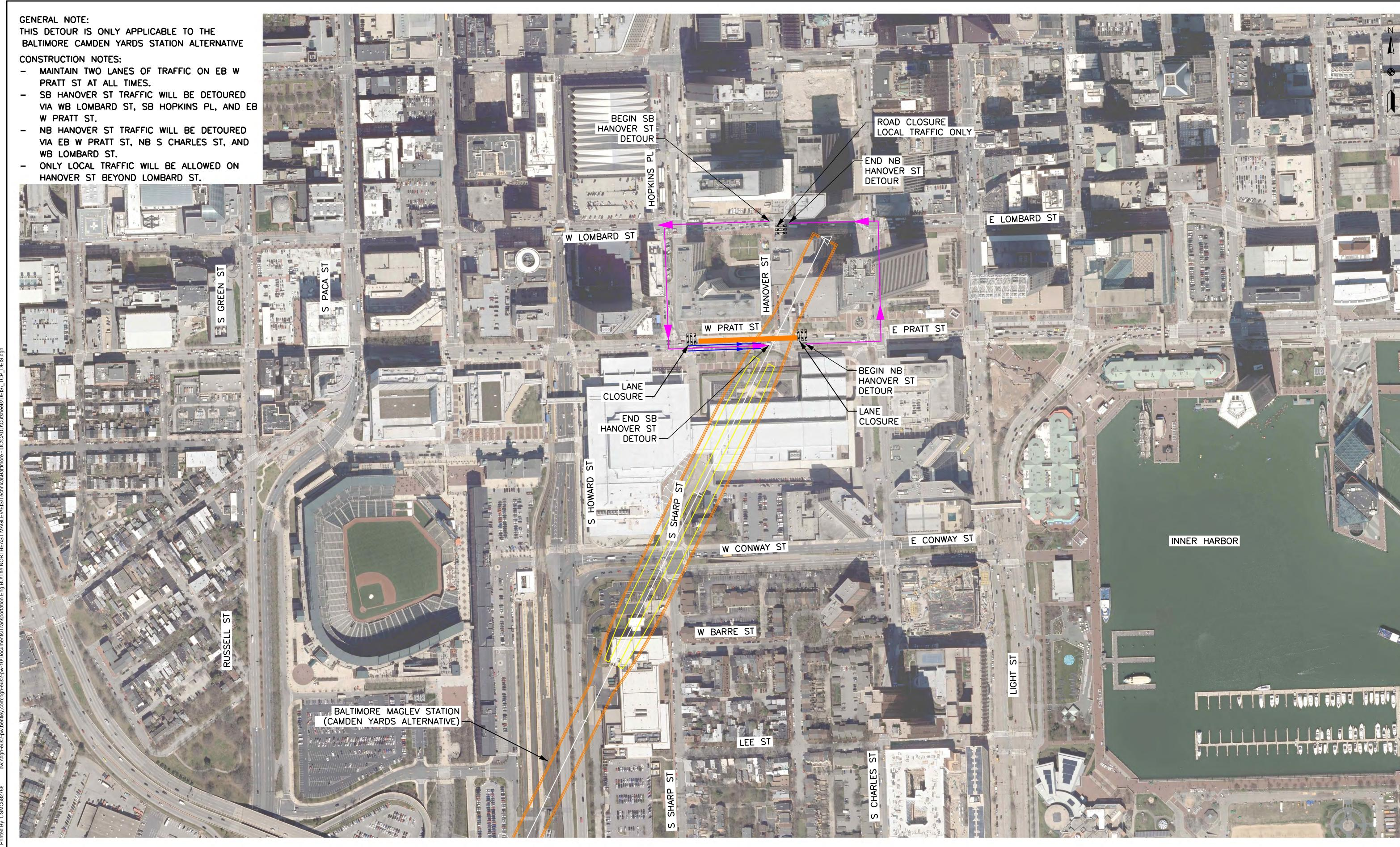


BWRR BALTIMORE-WASHINGTON RAPID RAIL

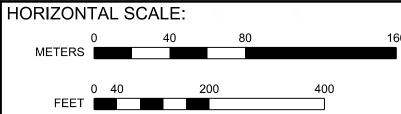
NONE

TRAFFIC CONTROL PLANS PRATT ST

DRAWING NO. TCP-54 SHEET NO.







VERTICAL SCALE:

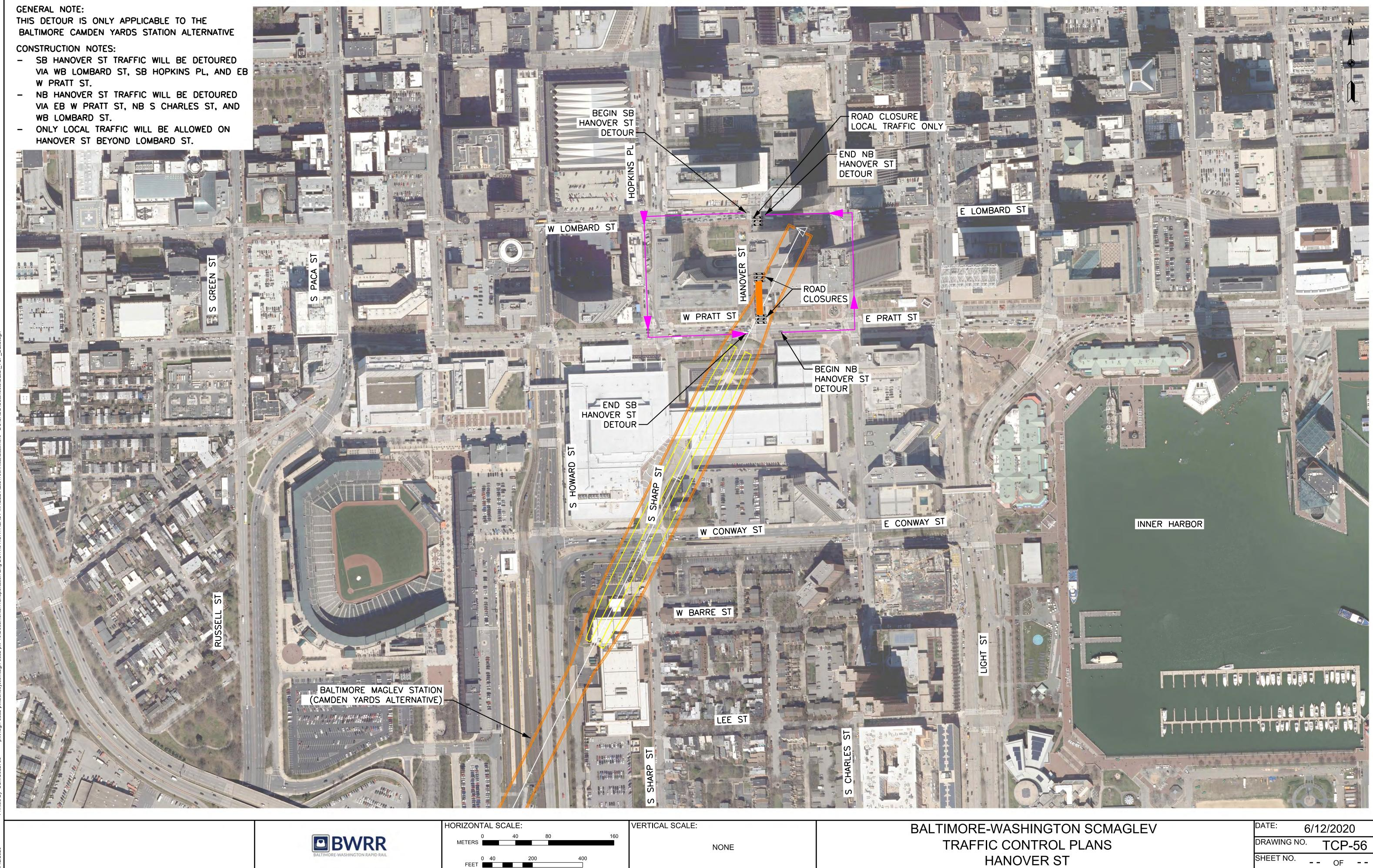
NONE

BALTIMORE-WASHINGTON SCMAGLEV
TRAFFIC CONTROL PLANS
PRATT ST

DATE: 6/12/2020

DRAWING NO. TCP-55

SHEET NO. - - OF - -



0/2020